

RWE Renewables UK Dogger Bank South (West) Limited RWE Renewables UK Dogger Bank South (East) Limited

Dogger Bank South Offshore
Wind Farms

Archaeological Trial Trenching Phase 1 (Final)
Part 4 of 4

**Pre-Examination Procedural Deadline** 

Document Date: October 2024

**Application Reference:** 10.7

Revision Number: 01

Classification: Unrestricted







Company:	RWE Renewables UK Dogger Bank South (West) Limited and RWE Renewables UK Dogger Bank South (East) Limited	Asset:	Development		
Project:	Dogger Bank South Offshore Wind Farms	3			
Document Title or Description:					
Document Number:	005405060-01	Contractor Reference Number:	N/A		

COPYRIGHT © RWE Renewables UK Dogger Bank South (West) Limited and RWE Renewables UK Dogger Bank South (East) Limited, 2024. All rights reserved.

This document is supplied on and subject to the terms and conditions of the Contractual Agreement relating to this work, under which this document has been supplied, in particular:

## LIABILITY

In preparation of this document RWE Renewables UK Dogger Bank South (West) Limited and RWE Renewables UK Dogger Bank South (East) Limited has made reasonable efforts to ensure that the content is accurate, up to date and complete for the purpose for which it was contracted. RWE Renewables UK Dogger Bank South (West) Limited and RWE Renewables UK Dogger Bank South (East) Limited makes no warranty as to the accuracy or completeness of material supplied by the client or their agent.

Other than any liability on RWE Renewables UK Dogger Bank South (West) Limited and RWE Renewables UK Dogger Bank South (East) Limited detailed in the contracts between the parties for this work RWE Renewables UK Dogger Bank South (West) Limited and RWE Renewables UK Dogger Bank South (East) Limited shall have no liability for any loss, damage, injury, claim, expense, cost or other consequence arising as a result of use or reliance upon any information contained in or omitted from this document.

Any persons intending to use this document should satisfy themselves as to its applicability for their intended purpose.

The user of this document has the obligation to employ safe working practices for any activities referred to and to adopt specific practices appropriate to local conditions.

Rev No.	Date	Status/Reason for Issue	Author	Checked by	Approved by
01	October 2024	Submission at Pre- Examination Procedural Deadline	AOC	RWE	RWE







Plate 2.9: Trench 65. Excavated slot through furrow [6501]. Looking west.



Trench 73. Trench shot showing furrows in plan, looking north-northwest. Plate 2.10:



Plate 2.11: Trench 76. Section of furrow [7602], looking southwest.



Trench 60, Section of pit [6005], looking southwest.



Trench 60. Plan view of ditch [6013]=[6007] and furrow [6009], looking northwest. Plate 2.13:



Trench 60. Pre-excavation plan view of furrows, looking east.



Plate 2.15: Trench 60. Furrow [6019], looking west.



Plate 2.16: Trench 66. Plan view of stone fill 6615 in pit [6603], looking south.



Plate 2.17: Trench 66. Pit [6603] after full excavation, looking southeast.



Trench 66. Section of ditch [6605] and furrow [6620], looking southeast.



Plate 2.19: Trench 74. Plan view of pit [7402], looking southwest.



Plate 2.20: Trench 75. Plan view of ditch recut [7502], looking north.



Trench 75. North-facing section of ditch [7503] and recuts [7502], [7504]. Looking south. Plate 2.21:



Plate 2.22: Trench 75. Mid-excavation view of ditch [7502], showing stones in fill (7505), looking south.



Trench 77. North facing section of ditch [7702], looking south.



Trench 81. North facing section of ditch [8107] and recut [8105] (Group DBS3/5), looking south. Plate 2.24:



Plate 2.25: Trench 81. Plan view of ditch [8107] and recut [8105] (Group DBS3/5), looking east.



Trench 81. Southeast facing section of irregular linear feature [8110] (right) and furrow [8109], Plate 2.26: looking northwest.



Plate 2.27: Trench 88. Post-excavation trench shot, looking north.



Plate 2.28: Trench 87. Pre-excavation trench shot, looking north.



Plate 2.29: Trench 82. Pre-excavation trench shot. Chalk natural with ditch Group DBS3/1 in foreground. Looking south.



Trench 82. Pre-excavation trench shot showing change in depth, looking north.



Plate 2.31: Trench 89. Pre-excavation trench shot, showing depth of overburden deposits. Looking north.



Plate 2.32: Trench 86. Pre-excavation trench shot, showing depth of overburden deposits. Looking north.



Plate 2.33: Trench 86. Pre-excavation trench shot showing pits in foreground, looking south.



Plate 2.34: Trench 82. East facing section of [8205] (Group DBS3/1), looking west.



Trench 89. West facing section of ditches [8912] and [8915] (Group DBS3/1), looking east. Plate 2.35:



Trench 87. West facing section of ditch [8704] (Group DBS3/1), looking east.



Plate 2.37: Trench 87. East facing section of [8704] (Group DBS3/1), looking west.



Working view of site staff in Trench 87 showing the slope upwards out of the valley base, looking north-northeast.



Trench 88. East facing section of trackway ditch Group DBS3/1, looking west. Plate 2.39:



Trench 86. East facing section of trackway ditch Group DBS3/2, looking west.



Trench 86. Oblique view of trackway ditch Group DBS3/2, looking southeast. Plate 2.41:



Trench 86. West facing section of trackway ditch Group DBS3/3, looking east.



Trench 89. West facing section of trackway ditch Group DBS3/3, looking southeast. Plate 2.43:



Trench 88. West facing section of trackway ditch Group DBS3/3, looking east.



Trench 86. Sections of pit [8624] truncated by pit [8626], looking northwest. Plate 2.45:



Plate 2.46: Trench 86. South facing section of pit [8624], with iron object DBS3/RF4 in-situ, looking north.



Plate 2.47: Trench 86. Earlier large pit [8624] truncated by pits [8628] and [8630], looking southeast.



Trench 86. Southeast facing section of pits [8618], [8619] and [8620], looking northwest.



Plate 2.49: Trench 86. West facing section of 100% excavated pits [8618], [8619], and [8620], looking east.



Plate 2.50: Trench 87. West facing section of intercutting features [8705], [8706], [8708], and [8740] looking east.



Trench 87. East facing section of pits [8708] and [8744] cut by pit [8707], looking west. Plate 2.51:



Trench 87. Relationship slot between pits [8706], [8708], [8707], [8744], and ditch [8705]. Looking southwest.



Plate 2.53: Trench 88. West facing section of pit [8805], looking east.



Plate 2.54: Trench 89. West facing section of Monolith sample {DBS3/57}, looking east.



Trench 86. West facing section of Monolith sample {DBS3/63}, looking east. Plate 2.55:



Trench 87 West facing section of colluvial deposit (8742) (Group DBS3/8), looking northwest. Plate 2.56:



Plate 2.57: Trench 87. West facing section of colluvial deposit (8742) (Group DBS3/8), looking east.



Plate 2.58: Trench 87. West facing section of deposit (8743) (Group DBS3/8) towards north end, looking east.



Plate 2.59: Trench 88. West facing section of colluvial deposit (8824) (Group DBS3/8), looking east.



Trench 88. West facing section of colluvial deposit (8824) and ditch [8809], looking southeast.



Trench 88. East facing section of colluvial deposit (8803) (Group DBS3/8) north end of trench. Plate 2.61: Looking west.



Trench 88. Section sequence of natural deposits (8840), (8823) (Group DBS3/7), and colluvial Plate 2.62: deposit (8824) (Group DBS3/8). Located at south end of trench, looking east.



Plate 2.63: Trench 89. West facing section of natural gravel deposit (8938) (Group DBS3/7) overlain by colluvial deposit (8939) (Group DBS3/8), looking east.



Trench 89. West facing section of overburden deposits at south end of trench, looking east.




Plate 2.65: Trench 86. West facing section of deposit sequence, towards north end, looking east.



Trench 86. West facing section of natural gravel deposit (8603) (Group DBS3/7) overlain by colluvial deposit (8602) (Group DBS3/8), looking east.



Plate 2.67: Trench 89. Southwest facing section of pit [8910], looking northeast.



Plate 2.68: Trench 83. Plan view of gully [8307] and pit [8305], looking southwest.




Plate 2.69: Trench 83. Southwest facing section of pit [8305], looking northeast.



Plate 2.70: Trench 85. North facing section of ditch [8505] and recut [8503] (Group DBS3/4), looking south.



Trench 84. Plan view of ditch [8403] and recut [8405] (Group DBS3/4), looking southeast. Plate 2.71:



Trench 84. West facing section of terminus [8412], looking east.



Plate 2.73: Trench 84. Northwest facing section of pit [8410], looking southeast.



Plate 2.74: Trench 84. Northeast facing section of [8410], looking southwest.



Plate 2.75: Trench 90. Plan view of pit [9004], looking south.



Trench 90. Northeast facing section of pit [9004], looking southwest.



Trench 91. East facing section of ditch terminus [9102] (Group DBS3/9), looking west. Plate 2.77:



Trench 91. North facing section of 100 % excavated ditch terminus [9102] (Group DBS3/9), looking Plate 2.78: south.



Trench 109. Southwest facing section of ditch [10903], looking northeast.



Trench 110. Section of pit [11005], looking south. Plate 2.80:



Trench 110. Northwest facing section of ditch [11007], looking southeast. Plate 2.81:



Trench 111. Southwest facing section of ditch [11103], looking northeast. Plate 2.82:



Plate 2.83: Trench 111. Southeast facing section of ditch [11107] (Group DBS4/1), looking north.



Trench 112. Southeast facing section of ditch [11202] and [11205], looking northwest. Plate 2.84:



Trench 115. Mid-excavation plan view of pit [11504], looking southeast. Plate 2.85:



Plate 2.86: Trench 115. Northwest facing section of 50% excavated pit [11504], looking southeast.



Trench 117. Southwest facing section of ditch [11704], looking northeast. Plate 2.87:



Trench 117. Southeast facing section of ditch [11704], looking northwest. Plate 2.88:




Plate 2.89: Trench 117. Plan view of ditch [11704], looking northwest.



Plate 2.90: Trench 118. South facing section of ditch [11803], looking north.



Plate 2.91: Trench 118. North facing section of ditch [11803], looking south.





AOC Archaeology Group, The Raylor Centre, James Street, York, YO10 3DW tel: 01904 413 404 | e-mail: york@aocarchaeology.com